## **Fare Information**

Adults (age 18-64) \$1.75
Senior Citizens/Persons with Disabilities \$1.00
Non-Peak Hours*\$ .85
(age 65+ with age ID, Medicare card
accepted. Persons with Disabilities require
ATS or other approved ID.)
Youth (age 6-17; with proof of age) \$1.50

height of the RED stripe on the handrail. Additional children or taller than the RED stripe shall pay youth fare.)

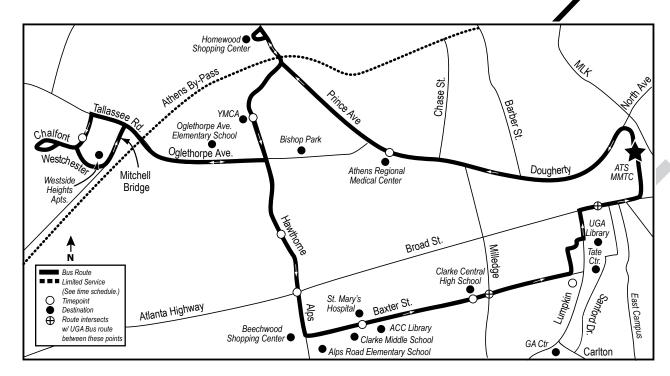
# **Passes**

If you are a frequent rider of The Bus, you may want to consider purchasing a pass. Passes do not have a time limit. Transfers are issued free when the driver checks the pass.

#### **Pass Prices**

Adult 22-Ride\$	31.00
Youth 22-Ride\$	28.00
Senior Citizen/Persons w/Disabilities 22-Ride\$	18.00
Adult 10-Ride\$	17.50
Youth 10-Ride\$	15.00
Senior/Disabled 10-Ride\$	10.00







Athens Regional Medical Center Homewood Shopping Ctr. YMCA

YMCA
Westside Heights Apts.
Forest Heights
Oglethorpe Avenue
Elementary School
Beechwood Shopping Center
Alps Road Elementary School
Clarke Middle School
St. Mary's Hospital
ACC Library
Clarke Central
High School

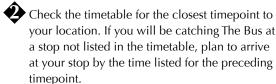


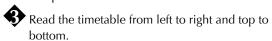
**UGA Campus** 

# **How to Ride the Bus**



f 1 Find your location on the map.





If you need to take more than one bus to reach your destination, ask your operator for a transfer.

Use exact fare. The operator cannot make change.

To indicate your stop, pull the cord located at the top of the windows or press the black strip between the windows.

## **Bus-N-Bike**

ATS "Bus n' Bike" program makes daily commuting much easier, safer, and more convenient for cyclists. Special carriers on the

front of the bus allow riders to easily store bicycles while riding. Each carrier can hold at least two adult-size bikes. For detailed information on how to load and unload your bike visit:

www.athenstransit.com/programs/busnbike.html

#### acctransit.athensclarkecounty.com

Type the address above into any browser at home or on your mobile device. This takes you to a real-time view of the ATS system on OTvia2™. The location of every bus and stop along all routes is represented on the map. The positions of the buses are updated automatically every few seconds. You can also see the estimated arrival times at each stop. So if you are waiting for a bus or wondering just how close the next bus or bus stop is, check out this app.

## **Prince Avenue**



## **Monday - Friday**

Arrives

Multi- Modal	ARMC	Home- wood	YMCA	Chalfont Lane	West- chester Dr.	Forest Heights	Broad & Alps	Baxter & Milledge	Baxter & Hull	UGA Arch	Multi- Modal
					6:35 am		6:43	6:50	6:53	6:56	7:00
7:15 am	7:25	7:28	7:30	7:38	7:40	7:42	7:50	7:57	8:00	8:05	8:10
8:15	8:25	8:28	8:30	8:38	8:40		8:50	8:57	9:00	9:05	9:10
9:15	9:25	9:28	9:30	9:38	9:40		9:50	9:57	10:00	10:05	10:10
10:15	10:25	10:28	10:30	10:38	10:40		10:50	10:57	11:00	11:05	11:10
11:15	11:25	11:28	11:30	11:38	11:40		11:50	11:57	12:00	12:05	12:10
12:15 pm	12:25	12:28	12:30	12:38	12:40		12:50	12:57	1:00	1:05	1:10
1:15	1:25	1:28	1:30	1:38	1:40		1:50	1:57	2:00	2:05	2:10
2:15	2:25	2:28	2:30	2:38	2:40		2:50	2:57	3:00	3:05	3:10
3:15	3:25	3:28	3:30	3:38	3:40	3:42	3:50	3:57	4:00	4:05	4:10
4:15	4:25	4:28	4:30	4:38	4:40		4:50	4:57	5:00	5:05	5:10
5:15	5:25	5:28	5:30	5:38	5:40	5:42	5:50	5:57	6:00	6:05	6:10
6:15	6:25	6:28	6:30	6:38	6:40						

## For Saturday service, see Route 5, Beechwood/Baxter.

#### **IMPORTANT NOTE:**

The Bus stops <u>many more</u> places along the route than are shown in the schedule. The times shown here are for these specific locations but are <u>not</u> the only stops along the route.

Call ATS at 706-613-3430 for more specific schedule and route information.

For additional information on UGA bus routes and transfer points please visit: www.transit.uga.edu.

Thank you for riding "The Bus." We hope your trip is pleasant. Please call our main office if you have any suggestions or comments: **706-613-3430.**